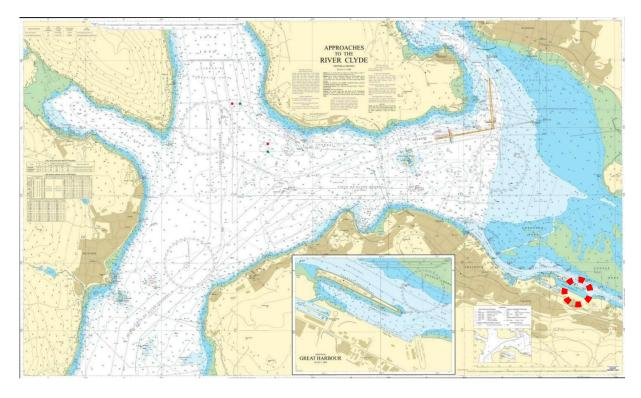
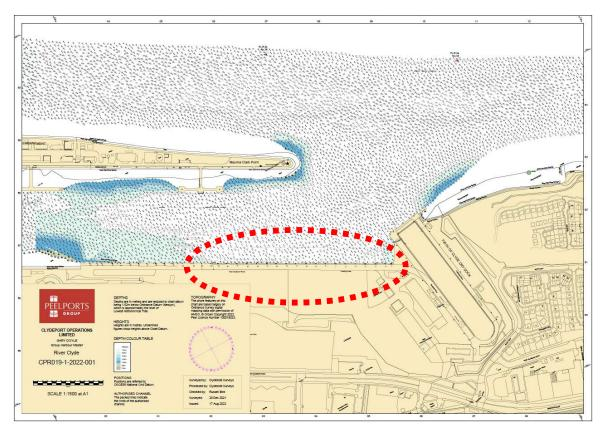
BERTH DATA SHEET

GREAT HARBOUR - GREENOCK








BERTH DATA SHEET

GREAT HARBOUR - GREENOCK



PARTICULARS/BASIC INFORMATION

| Admiralty Chart No. | 1994 | Survey Drawing No | CPR 019-1 |
|--------------------------|----------------------|----------------------|------------------------|
| Min. Depth Alongside | Refer Survey Drawing | Fendering | Some wooden piles |
| Quay Design | Solid stone | Avg Water Density | 1018 kg/m ³ |
| Latitude | 55°56.50′N | Longitude | 004°43.00′W |
| Quay length overall | 420m (repair quay) | Eastings/Northings | 392779, 6200918 |
| (Bollards 1 to 21) | 45m (barge berth) | | |
| No of berths | 2 | SWL Bollards design | 100T on repair quay |
| Max vessel LOA | Draft restricted | Avg bollard spacing | 21.5m (Bols 2 - 21) |
| Max vessel beam | N/A | Line of the berth | 116°/296° |
| Air Draught restrictions | None | Quayside SWL | 20 kN/m2 |
| ISPS Status | Compliant | Height of cope edge* | 5.8m |

^{*}from Chart Datum

QUAYSIDE FACILITIES – BY PRIOR ARRANGEMENT

| Fresh Water | On request (metered) | Shore Power | No |
|-------------|----------------------|-------------|-------------------|
| Port Waste | Yes | Cranes | Mobile crane only |

TIDAL INFORMATION – BASED ON GREENOCK

| HAT | 3.9m | MHWS | 3.4m |
|----------|------|------|-------|
| MHWN | 2.8m | MLWN | 1.0m |
| MLWS | 0.3m | LAT | -0.3m |
| Comments | | | |

BERTH OPERATOR

| NAME | Peelports | CONTACT DETAILS | 01475 726171 |
|------|-----------|-----------------|--------------|
|------|-----------|-----------------|--------------|

COMMENTS:

Harbour tugs berth in Great Harbour and local Sea Cadets operate small craft in this area.

Repair Quay – Peel Ports bollards 1-21 inc.

Riskend – Bollards 21-34

Tank Cleaning Berth – Peelports and Peel Land and Property

Serco base operate from the East and West Jetties